Learning from Writing in a Climbing Community

A CARLES IN SHE

Doug Hesse NCTE 2017 dhesse@du.edu



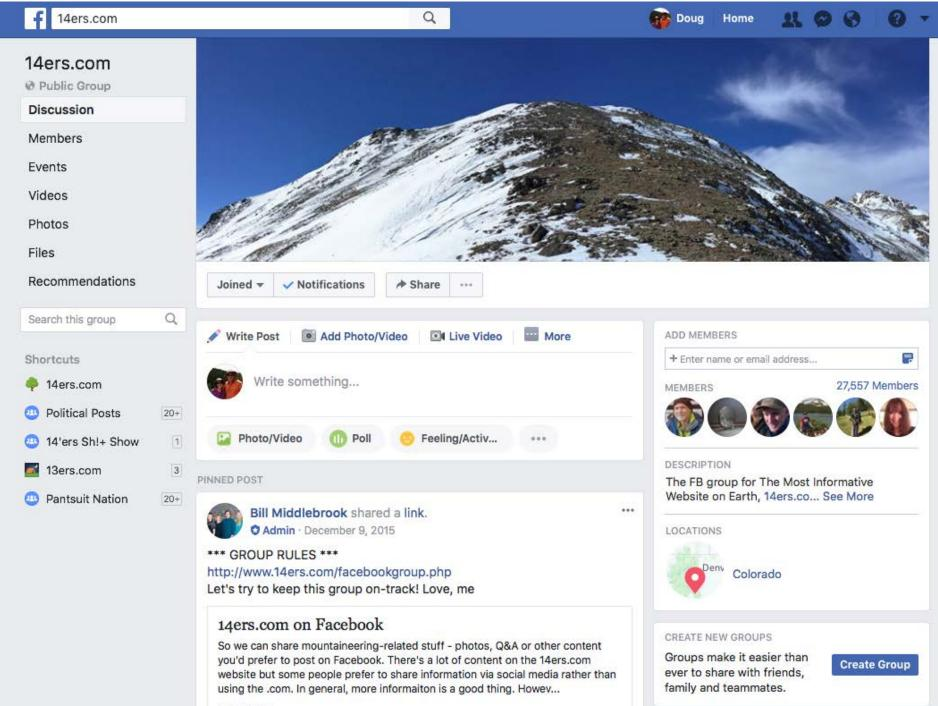
ATTENTION EVERYONE!!!! Ryan and Carlin were last seen on Capitol Sunday. They left camp around 5:00am and were seen at the top from my understanding but no one has heard from them since then. Cindy Brightwell is the sister of Carlin and has been in touch with Mountain Rescue Aspen all morning. MRA is putting together a team as we speak. If anyone has any information please get in touch with MRA immediately!!! We have friends that need our help! Let's do everything that we can!!

April 18 · Instagram · 😃

Nipper's never disappoints **#bahamamama \u00e9 \u00e9**



"We have friends that need our help! Let's do everything that we can!!"



14ERS.COM

1 600

5		PEAKS	R.
	14er Quick Li	nks	Ĩ
	Front Range Grays Peak	14,270'	
	Torreys Peak	14,267	
	Mt. Evans	14,264	
	Longs Peak	14,255'	
	Pikes Peak	14,255	
	Mt. Bierstadt	14,060'	
Î	Tenmile Range	14,000	
	Quandary Peak	14,265'	
	Mosquito Range	11,200	
	Mt. Lincoln	14,286'	
	Mt. Cameron	14,238'	
	Mt. Bross	14,172'	
	Mt. Democrat	14,148'	
	Mt. Sherman	14,036'	
i	Sawatch Range		
	Mt. Elbert	14,433'	
	Mt. Massive	14,421'	
	Mt. Harvard	14,420'	
	La Plata Peak	14,336'	•••
	Mt. Antero	14,269'	
	Mt. Shavano	14,229'	
	Mt. Belford	14,197'	
	Mt. Princeton	14,197'	
	Mt. Yale	14,196'	
	Tabeguache Peak	14,155'	•••
	Mt. Oxford	14,153'	••••
	Mt. Columbia	14,073'	•••
	Missouri Mountain	14,067'	
	Mt. of the Holy Cross		
	Huron Peak	14,003'	
	Elk Mountains		
	Castle Peak	14,265'	

PEAKS ROUTES

TRIP REPORTS

CONDITIONS



TRAILHEADS

CHECKLISTS SWAP/SHOP MY STUFF

A DESCRIPTION OF A DESC		Contraction in the second	
			2
Marble Mountain A	11/09	CUaaron	5
Mt. Democrat	11/08	duffpe	4
Challenger Point	11/06	kentmw	-
Mt. Princeton	11/05	earthins	2
Humboldt Peak	11/05	Giant hills	
Grays Peak	11/05	nomad	
Longs Peak	11/05	WillRobn	1
Uncompahgre Pe	11/05	Flyingfish	-
Mt. Evans	11/05	bmcqueen	4
Mt. Bierstadt	11/05	johnabo	
Grays Peak	11/05	johnabo	
Mt. Flora	11/04	dmtree	
Pikes Peak	11/04	Rach4074	
Pikes Peak	11/04	srtaylor	
Uncompahgre Pe	11/04	petersen	
Humboldt Peak	11/04	pbergm	
Mt. Lincoln	11/03	Dose	
Mt. Lincoln	11/03	Dose	
Mt. Elbert	11/03	Clovis O	
Quandary Peak	11/03	amycrou	
Mt. Princeton	11/03	Thevirtu	
Mt. Blaurock	11/03	Tufftom	
Mt. Yale	11/02	rbenedetti	
Cottonwood Peak	11/02	desertdog	
Mt. Bierstadt	11/02	gonefish	1
Mt. of the Holy C	10/30	MPlath	7
Mt. Columbia	10/29	rgarriott	
Dyer Mountain	10/29	jmanner	2
Mt. Evans	10/29	Eagle Eye	
Pikes Peak	10/29	bldguard	
San Luis Peak	10/29	alyannkar	

FORUM

MORE

Peak Conditions Trip Reports Trailheads Forum



Advice/Information Routes, Conditions, Equipment Trip Reports Short (one paragraph/3-4 photos), Extended Advocacy Fundraising Entertainments Jokes, Aesthetic images, etc.

14ers.com PE	aks Routes Trip Reports Conditi	ons Trailheads	CHECKLISTS SWAP/SHOP	My Stuff Forum	More	*) Q
Home Trip Reports Peak(s): Date Posted: Date Climbed: Author: Additional Members:	View Report Little Bear Peak - 14,037 feet 10/25/2017 10/22/2017 JQDivide FoodieHiker, bmcqueen	₩ Like / Dislike & Add a Report		otos 🏐 Print		

The Bear in October



Little Bear Peak and Lake Como when we arrived.

THE PLAN

So Brad is working on his "seasonal grid" for the 14ers. Staci and I are working on the 58. The weather was supposed to be nice. He asked if we wanted to go for Little Bear. I asked about conditions... favorable, but potentially not...possible snow in the gully and Hour Glass. He offered to bring rope. We said, let's go for it. We'd take the chance.

Though the peaks had gotten several snow storms this fall, there wasn't much snow in the southern Sangres. We missed out on Little Bear at least once this year due to weather. And we screwed up a chance on El Diente. We were stuck on 49 14ers... chasing that list can be a pain in the ass. (I'll be glad when we're done, and the pressure is off.) We thought if we could hit 50 this year, getting the remaining eight would be doable next year without too much hassle and some extra weekends in case of bad weather. We'll see. (As a side note. I'm not just chasing the list. I have more than 110 14er summits. I decided it's about time I did them all.)

Brad went up Como on Friday to hit Ellingwood and Blanca (fall grid) on Saturday. We arrived Saturday evening. He said that Blanca had good snow and was cautiously optimistic about Little Bear.

	> 14er Routes	The Maroon Bell	lls Routes 🔶 Route	e #1			
roon Peak -	South Ridge c	Change Route 🔻					Print
Description	Photos T	Горо Мар	Google Map	Profile †	Photo Stash		
Difficulty:	Class 3	Weather:	NOAA Link			Notice Area (11/31) Song Area Belley Reveal 13/31/	
	Maroon Lake	Conditions: Cell Signal?:	View (78 reports)				
	9,590 feet	Sheriff:	View (5 reports) Pitkin: 970-920-530	00			
	14,156 feet	Forest:	White River	10		A LOT A LOT A LOT AND A	
	4,800 feet	Wilderness:	Maroon Bells - Snow	wmass		A DECEMBER OF STREET	
	11.50 miles	Quad. Maps:	Log In to View			A REAL PROPERTY	
	View User Climb Times	Camping:	View on Google Map	ps			
Author: B	BillMiddlebrook	Eats:	View on Google Map	00			

Trailhead

Drive to Aspen and locate the start of to the Maroon Creek road at a roundabout ju where you'll pass a ranch - this is where the road is closed in winter. At 4.7 miles, restrictions to general travel on the Maroon Creek road. The road is closed to cars an overnight hiker. Overnight hikers are allowed to proceed any time of the day. C high camp, there's an overnight parking area on the left. The Crater Lake trail star

Route

Leave the Maroon Lake trailhead and walk west onto the trail near the lake - Photo begin your hike into the forest. Hike approximately 1.75 miles to reach another sig Creek trail to Crater Lake where you can see The Bells and West Maroon Creek to 1 lake and eventually into the trees where you may need to cross some small strean through heavy ground cover. At 10,200', ascend onto a talus field, down and over approx. 0.5 mile (Photo #3) to reach a cairned trail junction , near 10,400' - Phot Maroon Peak trail.

The next 2,800' of the route ascends Maroon's east slopes to reach the South Ridg climbing west up the slope - Photo #5. Taken from Pyramid Peak, Photo #6 is anot outcroppings and small cliff bands. Follow the trail as it swings left and zigzags alo hike to the ridge gets gradually more difficult and hard to follow. Look for cairns ar sections (Photo #8) to reach the crest of the South Ridge, near 13,250'. If the w is a good place for a decision on whether or not to proceed. Speedy climbers will t one of those climbers, plan on 2 or more hours to reach the top - then there's the

The remaining route requires careful route finding and the description bel the terrain and look for the safest route possible. Taken from the ridge, Phot can be confusing and the view from this area does not show all of the terrain. In s

Maroon Peak - South Ridge Change Route *

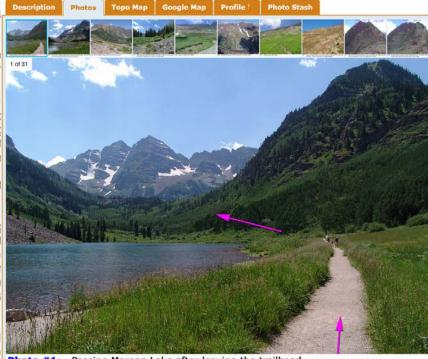
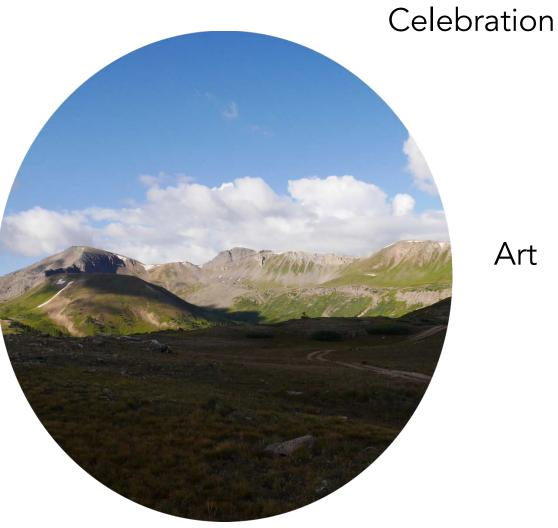


Photo #1: Passing Maroon Lake after leaving the trailhead.

Information



Art

Affiliation

Advocacy

Insiders and Outsiders

I bagged Gray's v. The cables route on Longs had ice v. Sunlight was my finisher

(Marmot)



Has anyone done Quandary, Elbert, or Torrey's/Greys in the past few days? It's looking like tomorrow will be a good day to get one last 14er in before I leave Colorado, but not sure about how much snow there is up there...and I'm at work, so don't have time to look up info online. TIA! I really would like to get one more in, if conditions allow. (Don't have winter equipment, except the clothing...)

Like Share

🐸 🗋 3

View 3 more comments

1

Audie Medina Looks like 3/4 in question have recent condition reports..



2 Replies



Colin Leipelt read the site. I just wrote condition report for grays and torreys on sunday, as did someone else.

Like · 🕑 2 · 19 hrs

A moderator turned off commenting for this post.

"A moderator turned off commenting for this post."

- Low prestige peaks
- Not from Colorado
- Didn't consult the dot com
- Lacks equipment

...

Contested Ethos and Identity

Guns

Dogs

Signs/Flags Cotton

Butts and Boobs

Gothic, Colorado

Making an identity Inscription in landscapes Present

Information and art Sustaining a tribe Posterity

Guanella Pass and the Sawtooth